### Soča Valley

Kayaking licences for sale in advance, proceeds fund boat access sites: https://dovolilnice.dolina-soce.si/

Cipra, 22.11.2021






















### **Permits and prices**





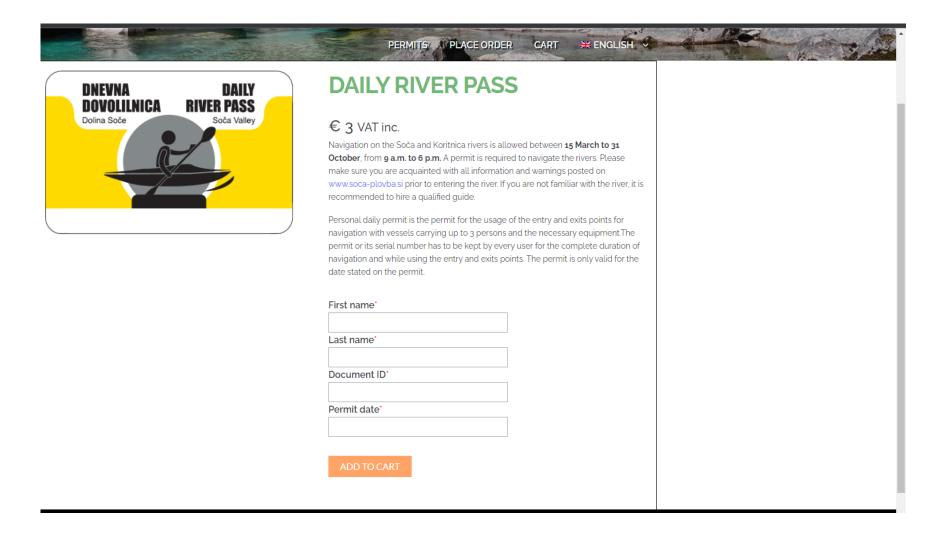








#### **Permits and prices**





# The reasons for introducing the online permits

Online permit sales were established at a time when agencies and Tourist information centers were closed due to the epidemic. In order for the kayakers to be able to go to the river without hindrance and meet the requirements of the Decree.

In addition to that we wanted to make it easier for the users to purchase The permits.

An online control of valid permits has also been established by the Inter-municipal Administration.



The reasons for introducing the online permits

Navigation on individual inland waters in its area is regulated by the local community in accordance with natural conditions with a general act on determining the navigation regime for the safety of navigation of everyone involved.

In determining the navigation regime, the local community must take into account the provisions of this Act and regulations issued on its basis, regulations on environmental protection, nature and water conservation, freshwater fishing and spatial planning, and natural conditions and other conditions that ensure the protection of human life and environment.





#### **Navigation Regime**

The navigation regime on a single inland waterway, connecting two or more local communities, is regulated by local communities by agreement. Navigation regime of volume - determination of the

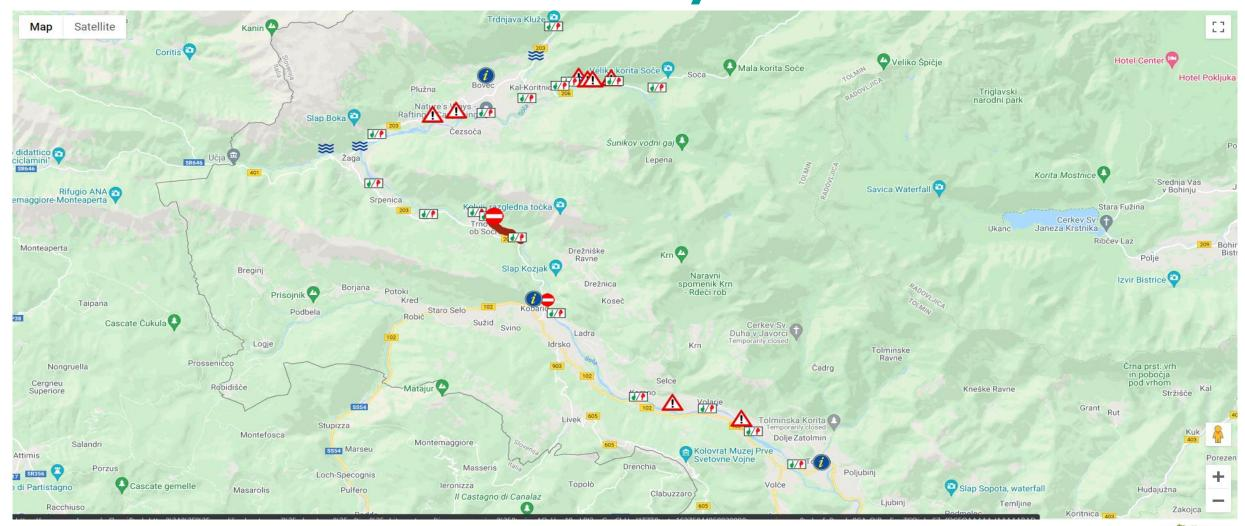
fairway and outline of the area where navigation is permitted for commercial, tourist, sports and recreational purposes, taking into account the danger of rising waters or other exceptional conditions;

- designation of the river area management;
- determination of the type of vessels and their propulsion;
- determination and marking of the entry and exit points according to the type of navigation;
- designation of the operator of the entry-exit point;
- display of bathing water area;
- determination of the time during which navigation is permitted;
- prohibition of navigation due to the specificity of the area, inappropriate weather or dangerous conditions;
- other conditions ensuring the protection of human life and the environment.





### Soča Valley area



#### **Navigation Regime**



Entry and exit allowed at 18 Entry / exit points where there are signboards, QR code.

Navigation in the fairway is allowed from 15 March to 31 October during the day, with entry into the river from 9 am onwards and exit from the river (Srpenica 1)

Srpenica 2 and Trnovo 1 and at the exit point Trnovo 2 until 8 pm; - at other entry and exit points and the exit point until 6 pm.



## **Monitoring**























## Ambasadors sending our messages accross...













## **FUTURE** One strategy for Doline Soče 2025-2030 Tight cooperation with Julian Alps ass. and Triglav national park Development of new product Sustainable mobility User friendly management of tourist movements Dolina Soče

